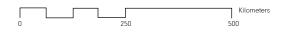


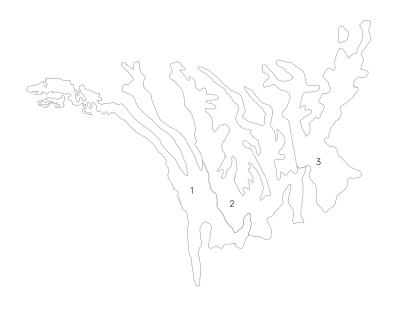
Railroads

MOUNTAINS OF SOUTHWEST CHINA ECOREGIONS

Shortfall Assessment to reach Target of 17% protected land in each terrestrial ecoregion







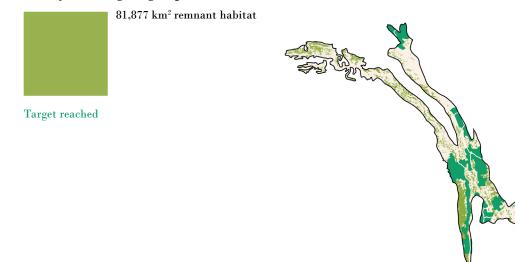
China, Myanmar

1 BIOME Temperate Conifer Forests

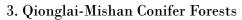
3 ECOREGIONS

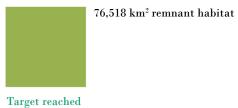
ENDEMIC PLANT SPECIES 3,500

ENDEMIC ANIMAL SPECIES 53



1. Nujian Langcang Alpine Conifer & Mixed Forests







2. Hengduan Mountains Subalpine Conifer Forests



113,169 km² remnant habitat

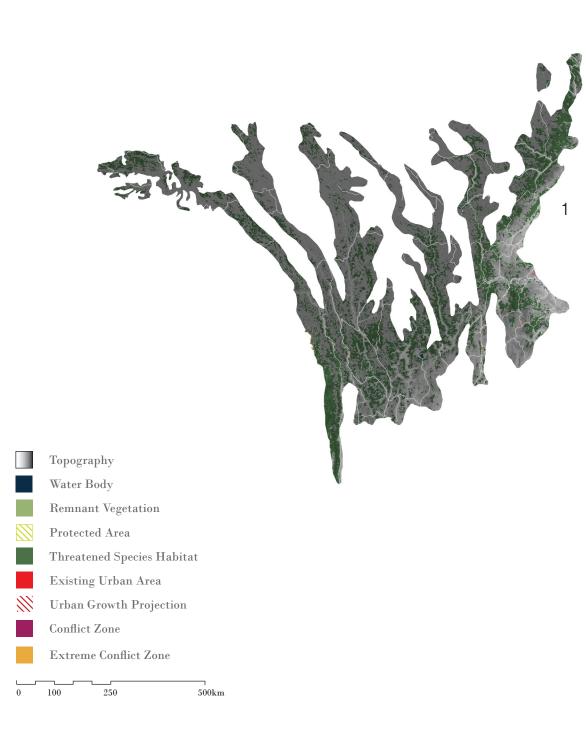
To reach Aichi Target of 17% +10,386 km² protected areas





MOUNTAINS OF SOUTHWEST CHINA | CONFLICTS

Conflicts between 2030 projected urban growth areas and threatened species habitats





7,556,000 Population

2015 URBAN POPULATION

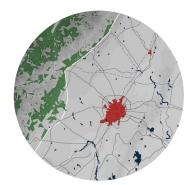
10,104,000 2030 URBAN POPULATION

66 THREATENED SPECIES

MAJOR CROPS wheat, maize, rice, soybeans

BIODIVERSITY THREATS

Logging Infrastructure Industrialization Poaching Dams



1. CHENGDU, CHINA

 2015:
 2030:

 7,556,000
 10,104,000

