SOUTHWEST AUSTRALIA



BIODIVERSITY TARGET

2020 TARGET: 17% protected



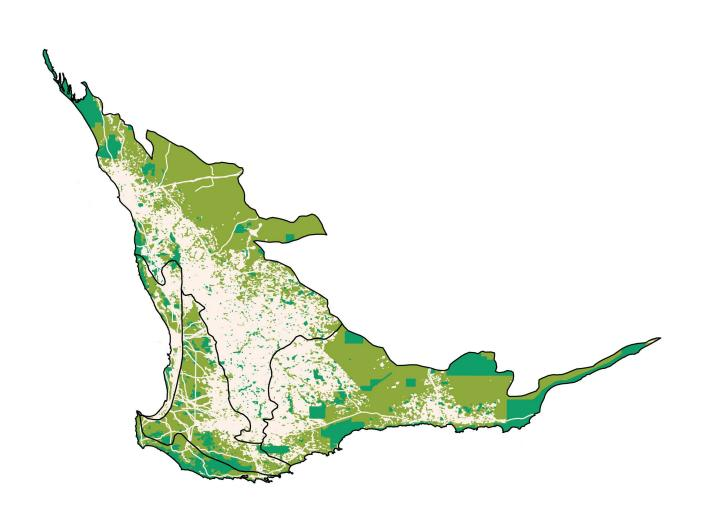
2015: 16.4% PROTECTED

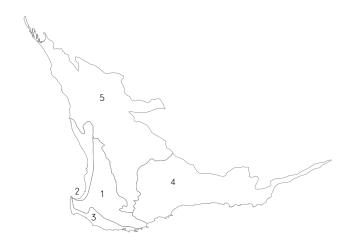
- Southwest Australia Hotspot
- Neighboring Hotspot
- Protected Area (IUCN Category I-IV)
- Protected Area (IUCN Category V-VI)
- Protected Area (IUCN Category NA)
- Urban Area
- Agriculture (0-100% landuse)
- Roads
- Railroads



SOUTHWEST AUSTRALIA ECOREGIONS

Shortfall Assessment to reach Target of 17% protected land in each terrestrial ecoregion





Australia

1 BIOME

Mediterranean Forests, Woodlands & Scrub

5 ECOREGIONS

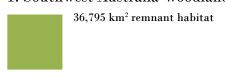
ENDEMIC PLANT SPECIES

2,948

ENDEMIC ANIMAL SPECIES

81

1. Southwest Australia Woodlands

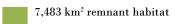


To reach Aichi Target of 17%

+2,941 km² protected areas



2. Swan Coastal Plain Scrub & Woodlands

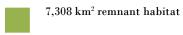


To reach Aichi Target of 17%

+899 km² protected areas



3. Jarrah-Karri Forest



Target reached



4. Esperance Mallee



5. Southwest Australia Savanna

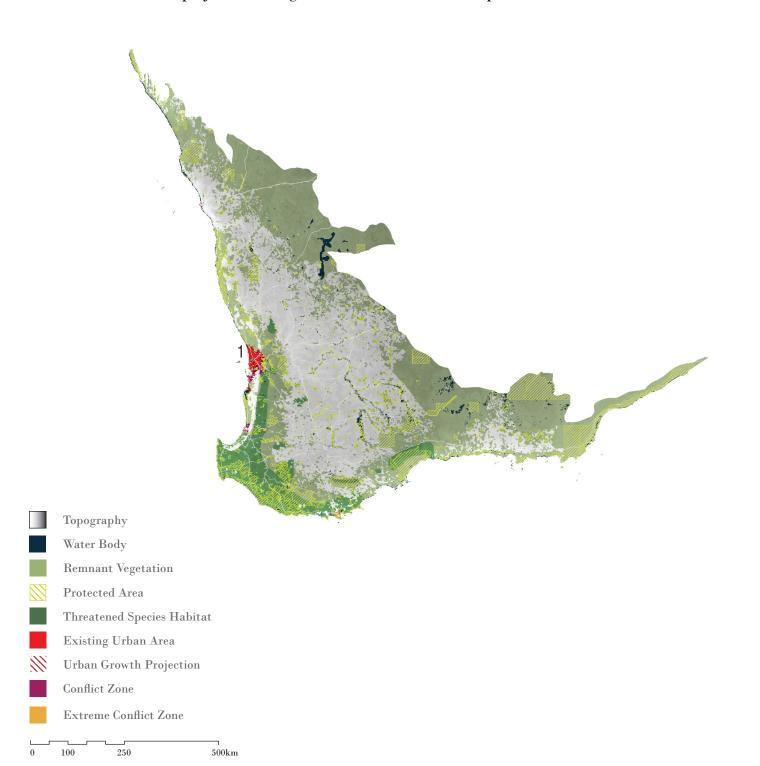






SOUTHWEST AUSTRALIA | CONFLICTS

Conflicts between 2030 projected urban growth areas and threatened species habitats





1,861,000 Population

2015 URBAN POPULATION

2,329,000 2030 URBAN POPULATION

11 THREATENED SPECIES

MAJOR CROPS

wheat, barley, tritical, oats, rapeseed, lupins, peas

BIODIVERSITY THREATS

Agricultural Expansion Low Density Urbanization/Sprawl Infrastructure Climate Change



1. PERTH, AUSTRALIA

POPULATION PROJECTIONS:

<u>2015:</u> <u>2030:</u> 1,861,000 2,329,000

- Topography
- Water Body
- Remnant Vegetation
- Protected Area
- Threatened Species Habitat
- Existing Urban Area
- W Urban Growth Projection
- Conflict Zone
- Extreme Conflict Zone